

DEBORD, MARTIN COUNTY, KENTUCKY



Charles Sexton CEO 270.832.5990 chuck@OneEastKY.com

37°44'51.49"N - 82°38'27.86"W

Table of Contents

- 1. AEROready Certified
- 2. Aerial Map
- 3. Aerospace in Kentucky
- 4. 500 Mile Interstate Map
- 5. Regional Transportation Map
- 6. Local Map

"Elevating Industry"

1. AEROready Certified


DEBORD, MARTIN COUNTY, KENTUCKY 37°44'51.49"N - 82°38'27.86"W

75

N T

The One East Kentucky Region has been certified as *AEROready* by 3rd Party Consultants.

A 4-month study concluded that our region has the necessary attributes for aviation and aerospace related industries to thrive.



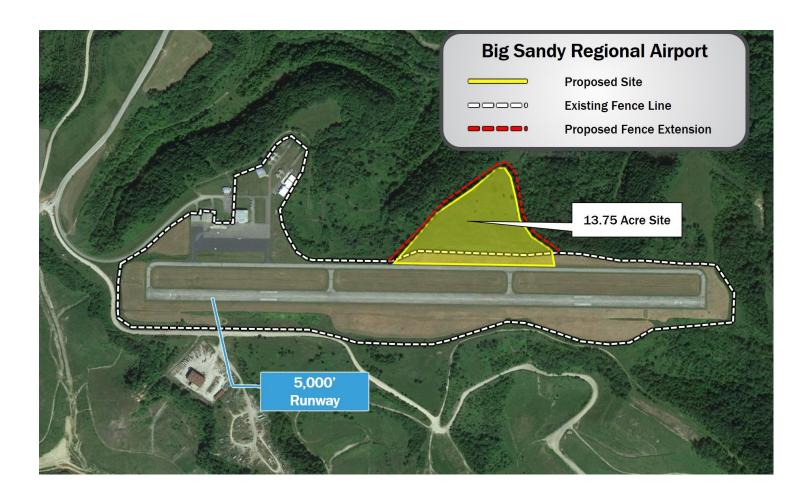
- 7,700 Individuals with skill sets necessary to the Aerospace and Aviation Industry
- FAA Certified A&P Mechanics training facility
- eKentucky Advanced Manufacturing Institute—CNC Machining Fast Track Training
- Available Industrial Property within Parks and at Regional Airports
- Centrally located to Aerospace and Aviation Clusters in Kentucky, Ohio, Virginia and Tennessee
- University based Aerospace Programs and Research (Morehead State University, University of Kentucky)
- Local training available at multiple KCTCS Campuses
- Pro-Business Communities that are aggressively seeking new investment from companies



2. Aerial Map

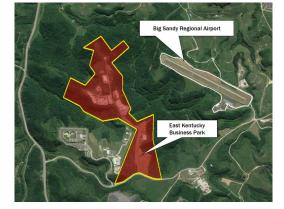
DEBORD, MARTIN COUNTY, KENTUCKY 37°44'51.49"N - 82°38'27.86"W

75



- 5,000 Foot Runway and RNAV (GPS) Guidance
- Airport seeking to encompass adjacent acreage
- Adjacent 180 Acre Industrial Park
- Additional 450+ Acres available next to airport
- 85% General Aviation, 12% Cargo, 3% Military





3. Aerospace in Kentucky

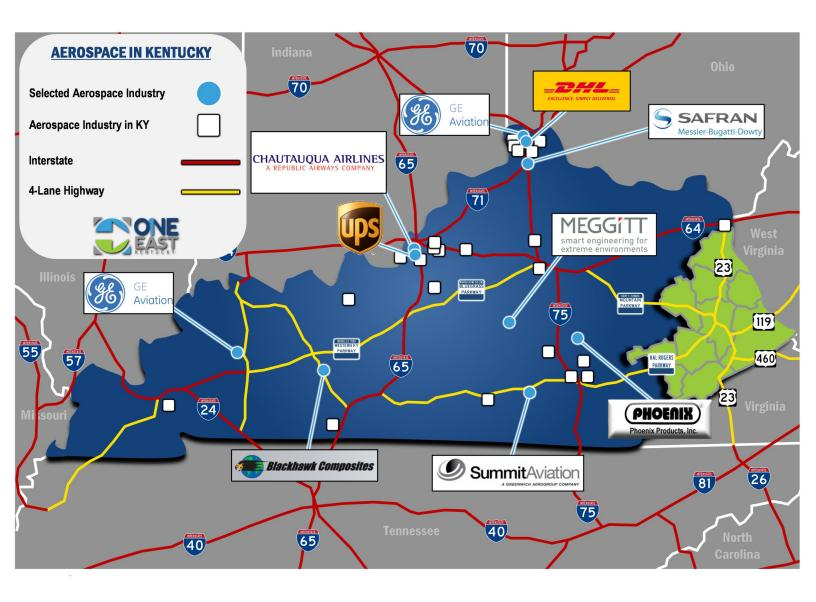
DEBORD, MARTIN COUNTY, KENTUCKY 37°44'51.49"N - 82°38'27.86"W

ΚΕ

ΝΤ

75

υc





4. 500 Mile Interstate Map

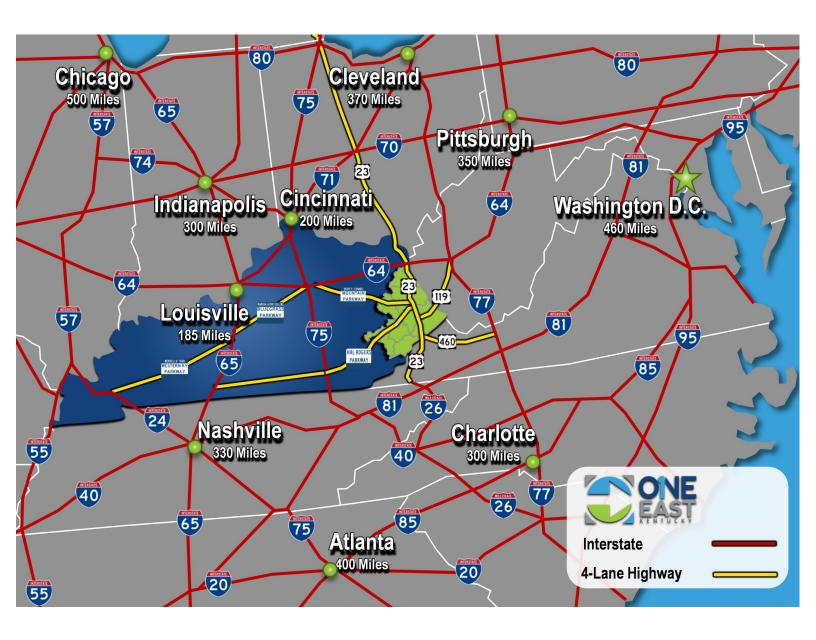
DEBORD, MARTIN COUNTY, KENTUCKY 37°44'51.49"N - 82°38'27.86"W

ΚE

ΝΤ

75

UC





5. Regional Transportation Map

DEBORD, MARTIN COUNTY, KENTUCKY 37°44'51.49"N - 82°38'27.86"W

ΚE

NTU

75





6. Local Map

DEBORD, MARTIN COUNTY, KENTUCKY 37°44'51.49"N - 82°38'27.86"W

ΚE

NTU

75



