

PIKEVILLE, PIKE COUNTY, KENTUCKY

37°25'29.22"N - 82°32'17.56"W



Charles Sexton

CEO

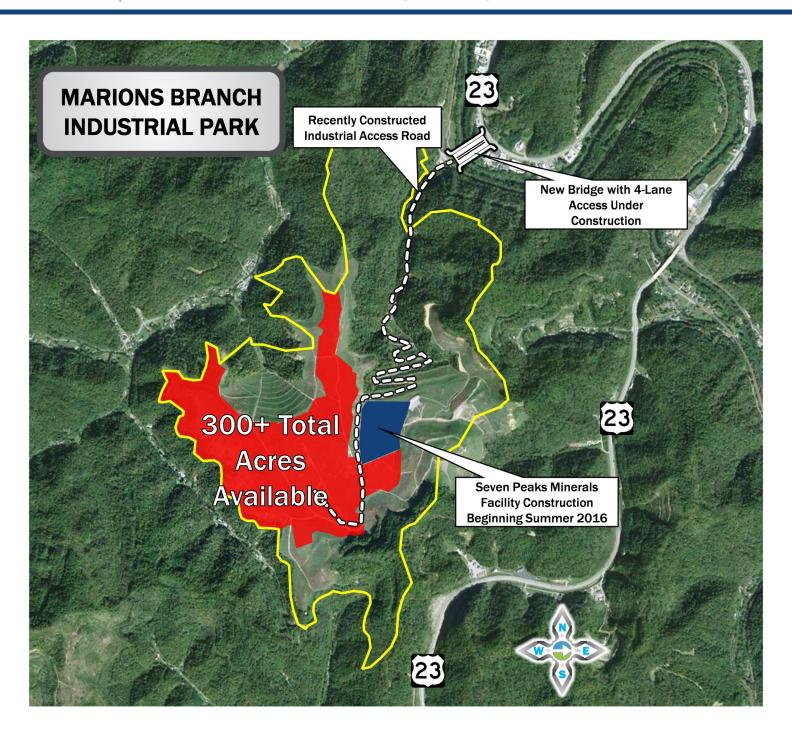
270.832.5990 chuck@OneEastKY.com

Table of Contents

- 1. Aerial Map
- 2. Proposed Lot Layout Map
- 3. Infrastructure Map
- 4. Topography Map
- 5. Regional Transportation Map
- 6. Local Map
- 7. Data



1. Aerial Map







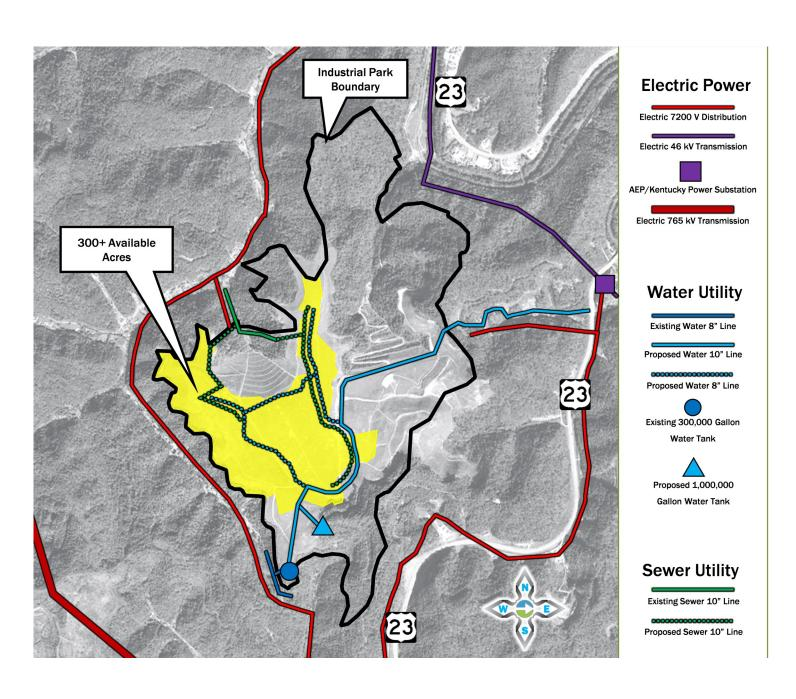
2. Proposed Lot Layout Map







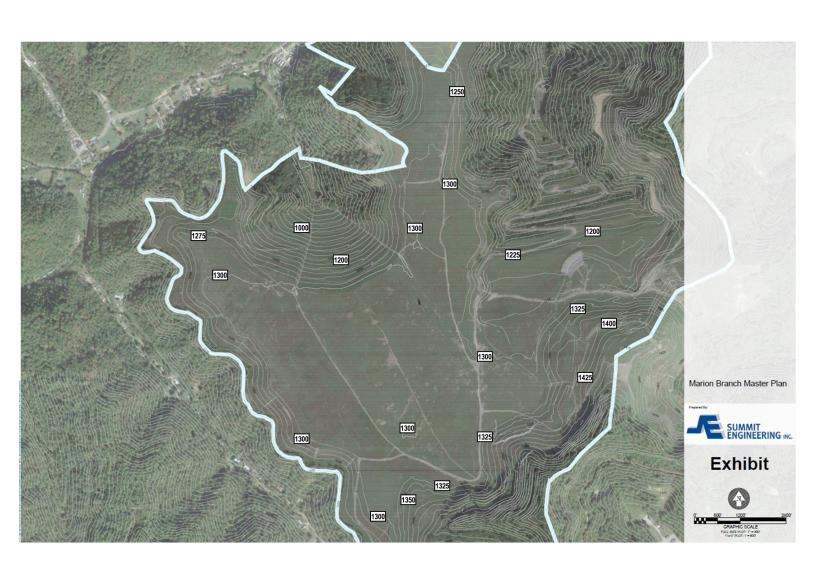
3. Infrastructure Map







4. Topography Map







5. Regional Transportation Map







6. Local Map







7. Data

PIKEVILLE, PIKE COUNTY, KENTUCKY 37°25'29.22"N - 82°32'17.56"W

GENERAL INFORMATION

Site Name: Marions Branch Industrial Park

Owner/Broker: City of Pikeville, KY

Marions Branch Drive, Pikeville, Address:

270.832.5990 Telephone Number:

Ownership: **Publicly Owned**

Other Tenants Addington (Announced), Wright-Nearby:

way Rental & Supply, Fastenal

Industrial-Light Zoning:

Acreage: 250+ Available

100 Year Flood-

No plain:

Elevation: Min: 1250 Max:1325

Water Table: N/A

Phase 1 Yes

Environmental:

ELECTRIC

Provider: AEP/Kentucky Power

Transmission Voltage to

Location:

Distribution Voltage to

7200V Location:

Secondary Voltage to

Location:

Is Dual Feed Available

from 1 Substation:

Is Dual Feed Available

from 2 Substations:

N/A

47kV & 765kV

Yes

N/A

NATURAL GAS

Natural Gas Wells Provider:

Located on Site

Gas Maini Size

Distance in Feet from

N/A Location to Gas Main:

Gas Pressure: N/A **Heat Value:** N/A

N/A

TELECOMMUNICATIONS

Local Exchange Carrier: AT&T Kentucky

ASDL available from C.O.

(Analog or Digital):

Yes

C.O. on Fiber Ring: Yes

Can Dual Service Be Pro-

vided from 2 C.O.s

Yes

Fiber Available: Yes

Fiber Provider: AT&T

ISDN Available from C.O.: Yes

Location of Closest Major

Carrier POP (Miles):

5 miles

SEWER

Provider: Pikeville Sewer

Sewer Main Size

10"

Is Use of Lift Required:

No

Treatment Plant Type

Activated Sludge

Treatment Plant Rated

2 mgd

Treatment Plant Excess

20,000 gpd (Sewer

Capacity:

Capacity:

Upgrade Planned to Provide 3 MGD)

WATER

Provider: Pikeville Water

Water Main Size:

10"

Static Pressure:

N/A

Residual Pressure:

N/A

N/A

Flow Per Minute:

Treatment Plant Rated Capacity:

4.5 mgd

1.5 mgd

Treatment Plant Excess

Capacity:

Access Road. US HWY 23 connects to Interstate 64, 95 miles north of park and Inter-

4-Lane US HWY 23 is adjacent

to park connected by Industrial

state 26, 90 miles south of

park.

TRANSPORTATION

Distance to Regional

Describe Highway

Airport:

Access:

Pike County Regional Airport / Hatcher Field is located13

miles from park

Tri-Cities Airport in Kingsport,

TN is 107 Miles form the park;

CRW (Yeager Airport in Distance to National/

Charleston, WV) is 120 Miles International Airport:

from park; BlueGrass Airport in Lexington, KY is 154 Miles

from park;

Name of Nearest

Port:

Port of Wurtland

Distance in Miles to

Nearest Port:

100 Miles

CSX

Main

Type of Port

Inland Riverport

Rail Service Carrier:

Main or Short Line:

Spur to Location: Nο

Distance to Rail Line:

Adjacent to Park Entrance No

Has Rail Access: Has River Access: Nο

PROTECTIVE SERVICES

Fire Insurance Class Rating:

N/A

Distance to Nearest

Pikeville Police Department is

Police Station:

4 miles form park

Distance to Nearest Fire Station:

Pikeville Fire Department is 4

Distance to Nearest

miles from park Pikeville Medical Center is 4

Hospital:

miles from park