## **KENTUCKY ENTERPRISE INDUSTRIAL PARK**



PIKEVILLE, PIKE COUNTY, KENTUCKY

37°25'29.22"N - 82°32'17.56"W



Colby Kirk President & CEO 606.791.2378 colby@OneEastKY.com

#### Table of Contents

- 1. Aerial Map
- 2. Proposed Lot Layout Map
- 3. Infrastructure Map
- 4. Topography Map
- 5. Regional Transportation Map
- 6. Local Map
- 7. Data

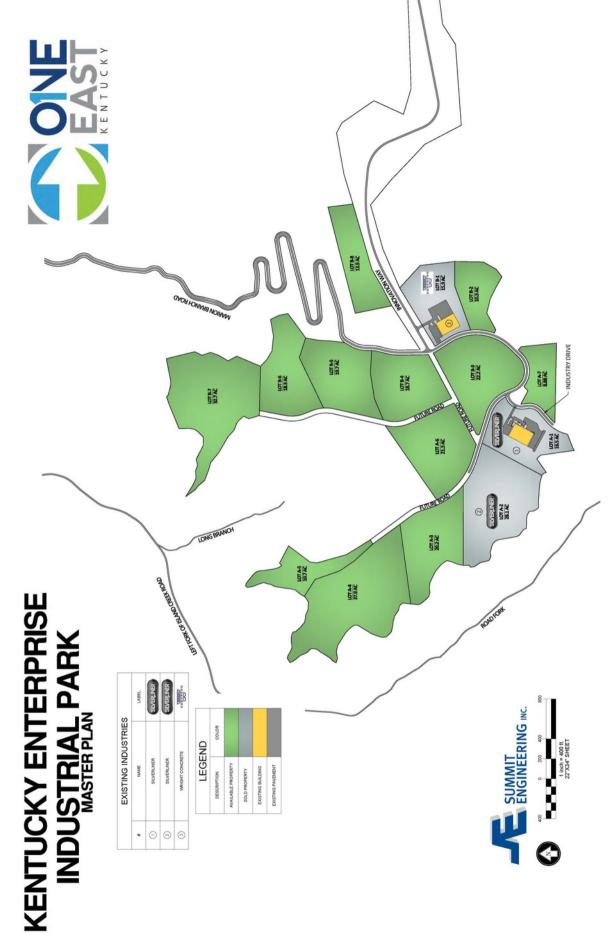
# KENTUCKY ENTERPRISE INDUSTRIAL PARK

1. Aerial Map

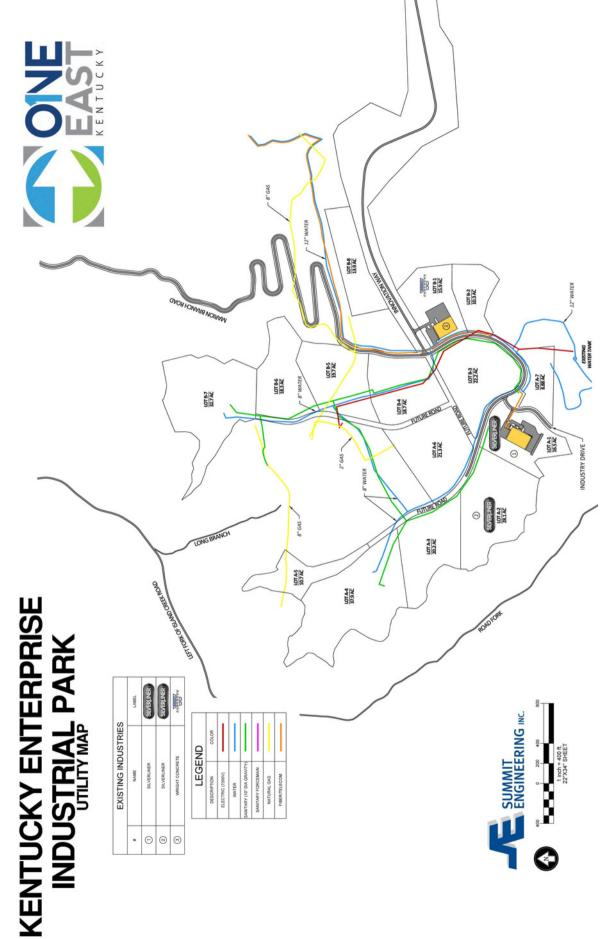
PIKEVILLE, PIKE COUNTY, KENTUCKY 37°25'29.22"N - 82°32'17.56"W



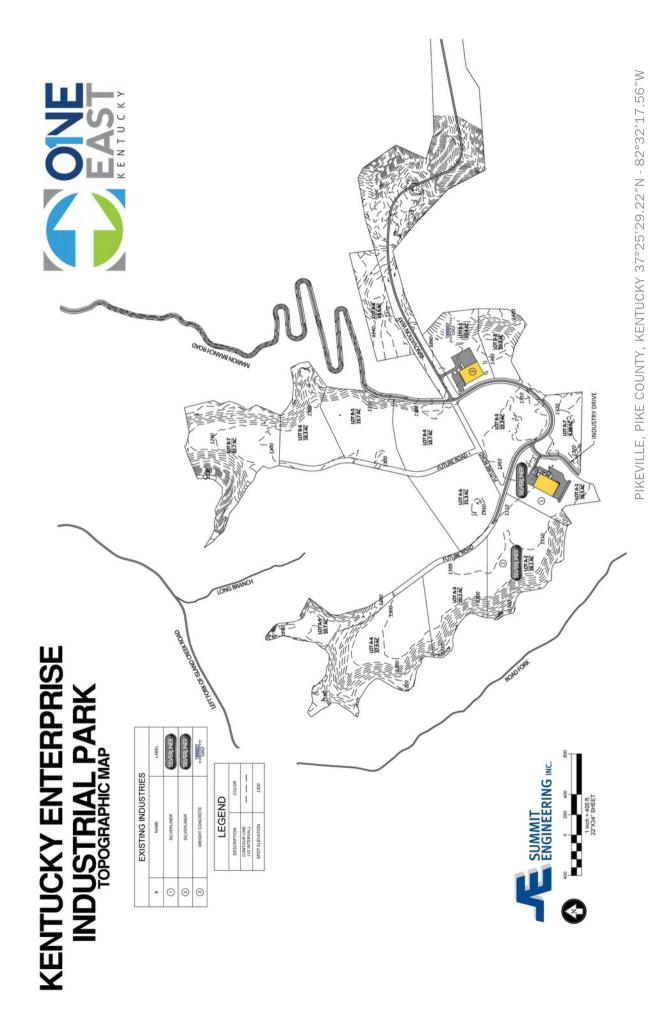




PIKEVILLE, PIKE COUNTY, KENTUCKY 37°25'29.22"N - 82°32'17.56"W

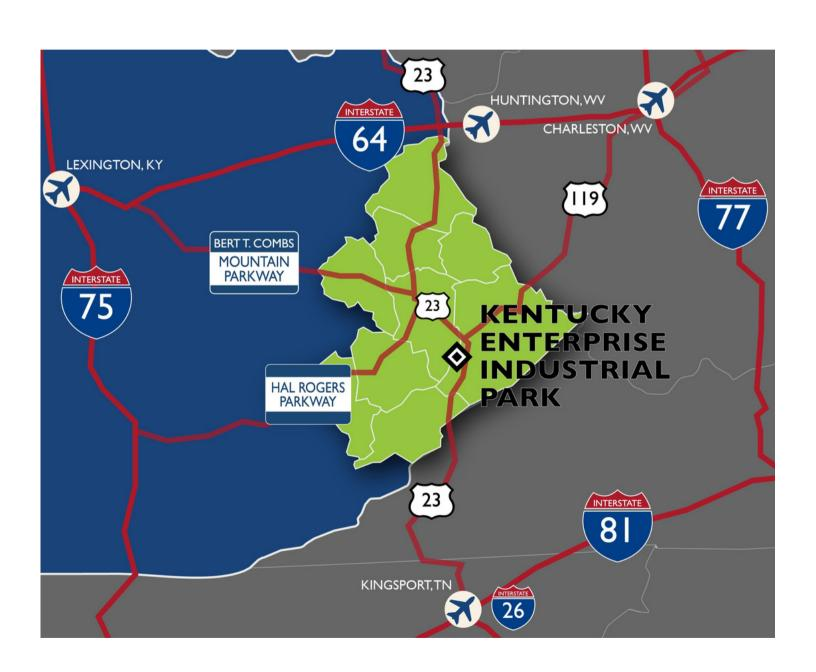


PIKEVILLE, PIKE COUNTY, KENTUCKY 37°25'29.22"N - 82°32'17.56"W



5. Regional Transportation Map

PIKEVILLE, PIKE COUNTY, KENTUCKY 37°25'29.22"N - 82°32'17.56"W





6. Local Map

PIKEVILLE, PIKE COUNTY, KENTUCKY 37°25'29.22"N - 82°32'17.56"W



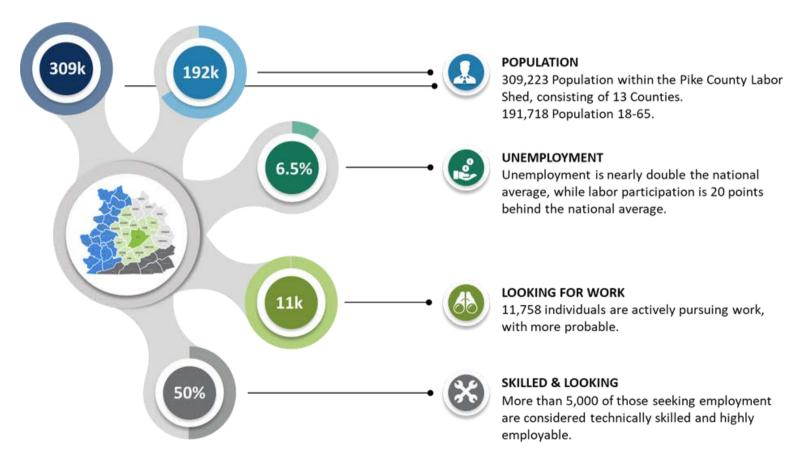


7. Data

PIKEVILLE, PIKE COUNTY, KENTUCKY 37°25'29.22"N - 82°32'17.56"W

### PIKEVILLE - PIKE COUNTY LABOR SHED QUICK FACTS

#### Data Sourced 2023





# **KENTUCKY ENTERPRISE** INDUSTRIAL PARK

7. Data

PIKEVILLE, PIKE COUNTY, KENTUCKY 37°25'29.22"N - 82°32'17.56"W

#### GENERAL INFORMATION

Site Name: Kentucky Enterprise Industrial Park

Owner/Broker: City of Pikeville, KY Address: Marions Branch Drive, Pikeville, KY **Telephone Number:** 606.791.2378

Ownership: Publicly Owned

Other Tenants Nearby: Wright Concrete,

AppalachianTank

Zoning: Industrial—Light Acreage: 190+ Available

100 Year Flood-

plain:

**Elevation:** Min: 1250 Max:1325

Nο

Water Table: N/A Phase 1 Yes **Environmental:** 

#### **ELECTRIC**

**Transmission Voltage to** 

Location:

Provider:

**Distribution Voltage to** 

Location:

Secondary Voltage to

Location:

Is Dual Feed Available

from 1 Substation:

Is Dual Feed Available

Provider:

**Gas Main Size** 

**Gas Pressure:** 

**Heat Value:** 

Distance in Feet from

**Location to Gas Main:** 

from 2 Substations:

AEP/Kentucky Power

47kV & 765kV Bracket the

Park. 138 kV in the Park

34.5 kV & 12.4kV

120/240, 120/208,

277/480

Yes

N/A

City of Pikeville

NATURAL GAS

8"

On-Site

N/A

N/A

Sewer Main Size

Capacity:

Capacity:

#### **TELECOMMUNICATIONS**

Local Exchange Carrier: AT&T Kentucky

ASDL available from C.O.

(Analog or Digital):

C.O. on Fiber Ring:

Can Dual Service Be Pro-

vided from 2 C.O.s

Fiber Available:

Yes

Yes

Yes

Yes

Fiber Provider: AT&T

ISDN Available from C.O.:

**Location of Closest Major** 

Carrier POP (Miles):

5 miles

#### **SEWER**

Provider: Pikeville Sewer

10"

No Is Use of Lift Required:

**Treatment Plant Type** 

**Activated Sludge** 

**Treatment Plant Rated** 

4 mgd

**Treatment Plant Excess** 

2.1 mgd

#### WATER

Pikeville Water Provider:

Water Main Size:

8"

**Static Pressure:** 

N/A

**Residual Pressure:** 

N/A N/A

Flow Per Minute:

6 mgd

Treatment Plant Rated

Capacity:

**Treatment Plant Excess** 

Capacity:

1.5 mgd

#### TRANSPORTATION

4-Lane US HWY 23 is adjacent to park connected by Industrial

**Describe Highway** Access:

Access Road, US HWY 23 connects to Interstate 64, 95 miles north of park and Interstate 26, 90 miles south of

park.

Distance to Regional

Airport:

located15 miles from park

Tri-Cities Airport in Kingsport, TN is 108 Miles form the park;

Pike County Regional Airport is

Distance to National/

CRW (Yeager Airport in **International Airport:** Charleston, WV) is 120 Miles

from park; BlueGrass Airport

in Lexington, KY is 154 Miles

Name of Nearest Port: Port of Wurtland

Distance in Miles to Nearest Port: 100 Miles Type of Port: Inland Riverport **Rail Service Carrier: CSX** 

Spur to Location: No

Main or Short Line: Main

Distance to Rail Line: Adjacent to Park Entrance

Has Rail Access: No

**Has River Access:** Nο

#### PROTECTIVE SERVICES

Fire Insurance Class

Rating:

N/A

Distance to Nearest **Police Station:** 

4 miles form park Pikeville Fire Department is 4

**Distance to Nearest** Fire Station:

miles from park

Pikeville Police Department is

Pikeville Medical Center is 4

**Distance to Nearest Hospital:** 

miles from park